



## **Average Hurricane Activity Changed**



## 'Average' Atlantic Hurricane Season \* Effective 2021

1981-2010

12 Named Storms
6 Hurricanes
3 Major Hurricanes



1991-2020

**14 Named Storms** 

7 Hurricanes

3 Major Hurricanes

\* Numbers for an average season reflect the climate record for tropical storms and hurricanes and use the most recent 3 decades as the period of reference. More at: <a href="http://bit.ly/NOAAHurricaneSeasonAverages">http://bit.ly/NOAAHurricaneSeasonAverages</a>





## 2021 Hurricane Predictions



ATLANTIC HURRICANE SEASON FORECAST

2021

Named Storms

Hurricanes

16-20

7-10

Major Hurricanes

ACE

Direct U.S. Impacts

3-5

120-160

3-5

Accumulated Cyclone Energy Rating







### **2021 Predictions:**

16 - 20 Named Storms

7 - 10 Hurricanes

3 - 5 Major Hurricanes

120 - 160 ACE Rating

(Accumulated Cyclone Energy

3 - 5 US Landfall

### 2021 Season (actual storms)

- 21 Named Storms
- 7 Hurricanes
- 4 Major Hurricanes
- 8 Made Landfall







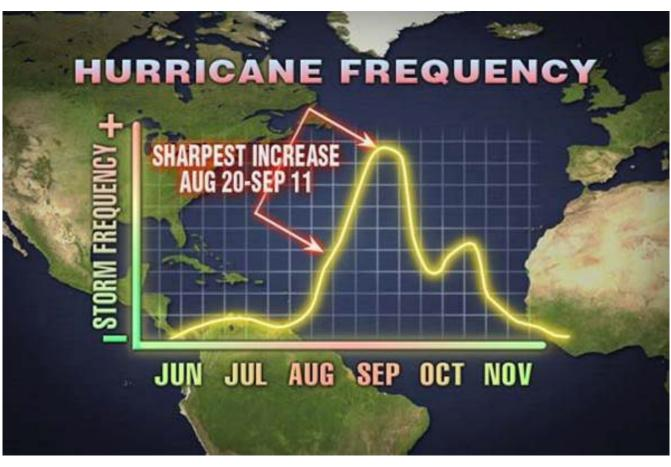
## ATLANTIC HURRICANE SEASON OUTLOOK 2022

	Named Storms	Hurricanes	Major Hurricanes	Direct U.S. Impact
2021	21	7	4	8
2022 Forecast	16-20	6-8	3-5	4-6
Normal	14	7	3	3.5



### **Seasonal Peak**









## Hurricane Harvey Damage





# Storm damage before flooding receded







## Hazards Associated With Hurricanes



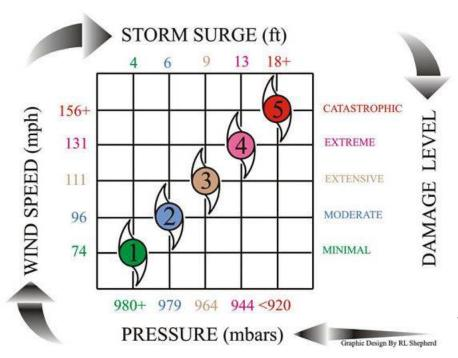




### **Hurricane Categories**



#### SAFFIR-SIMPSON HURRICANE SCALE



CAT I – minimal damage Winds 74-95 MPH, (64-82 kts)

CAT 2 – moderate damage Winds 96-110 MPH, (83-95 kts)

**CAT 3** – extensive damage Winds 111-130 MPH, (96-113 kts)

**CAT 4** – extensive damage Winds 131-155 MPH, (114-135 kts)

<u>CAT 5</u> – catastrophic damage Winds above 155 MPH(>135 kts)





#### PERSONAL DISASTER PREPAREDNESS

What is best / makes sense for you and your family?

What is most important to you?

Photos?

**Documents?** 

Xbox?

Laptop?

Pets?





The safety of your family during and after a hurricane is a direct result of your planning and readiness. At a minimum, you should:

- Have a family evacuation plan
- Have the following ready to bring with you:
  - At least a 3-day supply of water (one gallon per person, per day)
  - ✓ At least a 3-day supply of non-perishable food
  - At least, one change of clothing and shoes per person
  - ✓ One blanket or sleeping bag per person
  - ▼ First-aid kit ▼ Emergency tools ▼ Flashlight, extra batteries
  - ☑ Battery-powered NWR and a portable radio
  - ✓ Credit card and cash ✓ Extra set of car keys
  - Special items for infant, elderly or disabled family members
  - ✓ Prescription and non-prescription medicines
- Establish a long distance contact number outside the area in the event you are separated from your family members.
- Plan ahead if you have any special needs (EFM) family members or concerns.



## Tropical Cyclone Conditions of Readiness (COR)



#### COR V

No storm or destructive winds anticipated within 96 hours
 (Default condition during the hurricane season: June 1 - November 30)

#### **COR IV**

Destructive winds are anticipated within 72 hours.

#### **COR III**

Destructive winds are anticipated within 48 hours.

#### COR II

Destructive winds are anticipated within 24 hours.

#### COR I

Destructive winds are anticipated within 12 hours.





**COR V**: Set June 1<sup>st</sup> and is default through end of November.

#### **Personal Preparation:**

- -Plan out and drive your evacuation route.
- -Be prepared to protect your home and property by having window coverings ready. Do you have screws or anchoring eqpt for your window covers?
- -Make sure personal/family information is updated in NFAAS and TWMS.
- -Educate your family members/children about the Conditions of Readiness and Hurricane Categories.





**COR IV**: Destructive winds are anticipated within 72 hours.

#### **Personal Preparation:**

- -Monitor weather developments.
- -Review family evacuation plans.
- -Locate and gather all important family papers (including insurance).
- -Check all emergency supplies.
- -Prepare to board up your home if necessary.



### **IMPORTANT NOTE:**



Insurance companies will not allow you to add/make changes to flooding/windstorm policies\* once an active storm has entered the Gulf of Mexico. Know your policies and the levels of your coverage beforehand.

<sup>\*</sup>Note – flood insurance doesn't go into affect until 30 days after date of purchase.





**COR III:** Destructive winds are anticipated within 48 hours.

#### **Personal preparation:**

- -Finalize evacuation plans.
- -Remove all loose objects outside.
- -Ensure all vehicles are full of fuel.
- -Board up your home with plywood.
- -Pack evacuation vehicles.
- -Complete all unfinished emergency actions.





**COR II**: Destructive winds are anticipated within 24.

#### Personal preparation:

Your "GO" Kit should already be complete

EVACUATE WHEN ORDERED BY THE CO......

An ordered evacuation by the Commanding Officer is an ORDER!!!





**COR I:** Destructive winds are anticipated within 12 hours

IF YOU HAVE NOT LEFT YET, ...SHELTER IN PLACE... IF YOU LEAVE NOW YOU MIGHT BE STUCK ON THE ROAD OUT IN THE OPEN





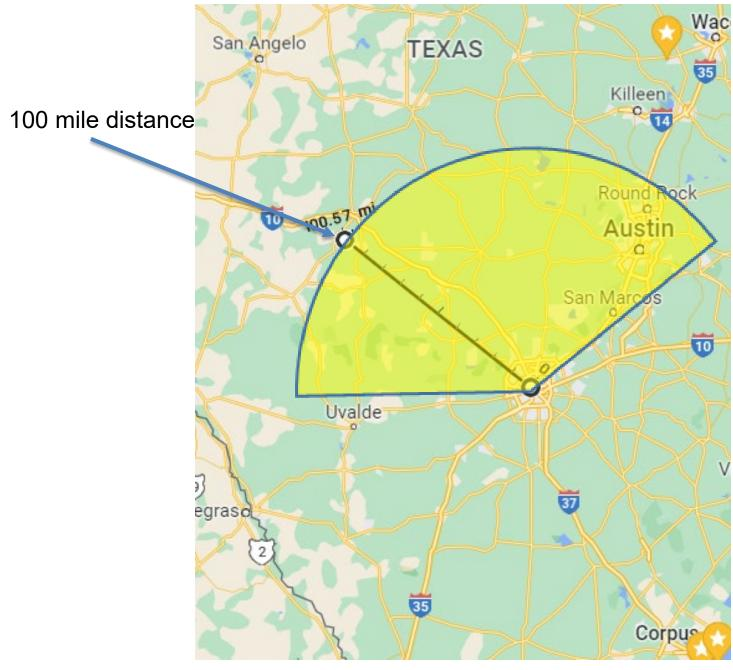
The NASCC safe havens are currently Joint Base San Antonio (JBSA) and Joint Reserve Base Fort Worth (JRBFW). All Military personnel or those designated as Recovery Essential remain within a one day drive of the safe haven.

All reimbursements are the current GSA rate for the JBSA area rate = \$188/day (\$124/hotel & \$64/MIE)

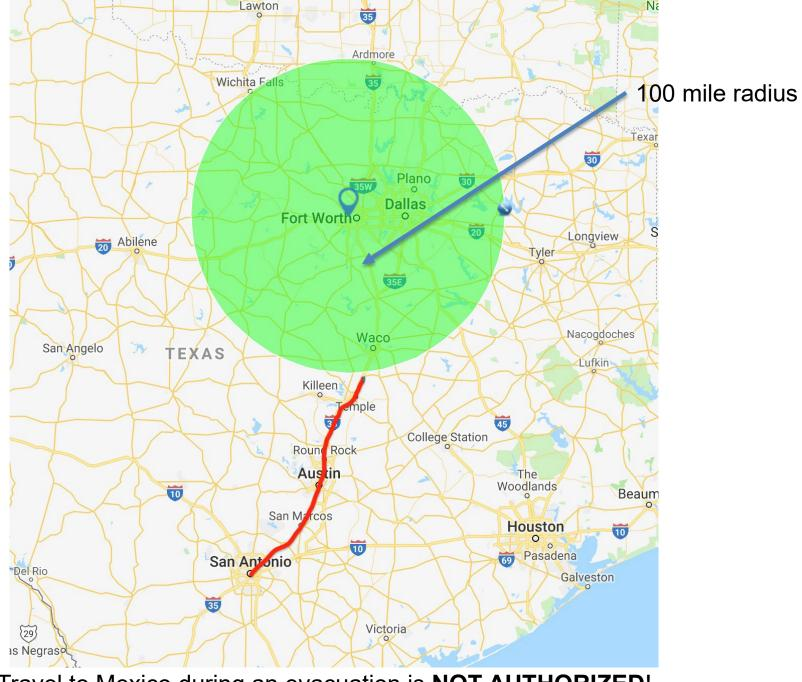
JRBFW area rate = \$231/day (\$167/hotel & \$64/MIE)

Evacuation areas are depicted in the next 2 slides. They are:

- JBSA and west or north/northeast from there within 100 miles.
- Within 100 mile radius of JRBFW and along the I-35 corridor south to San Antonio.



Travel to Mexico during an evacuation is **NOT AUTHORIZED!** 

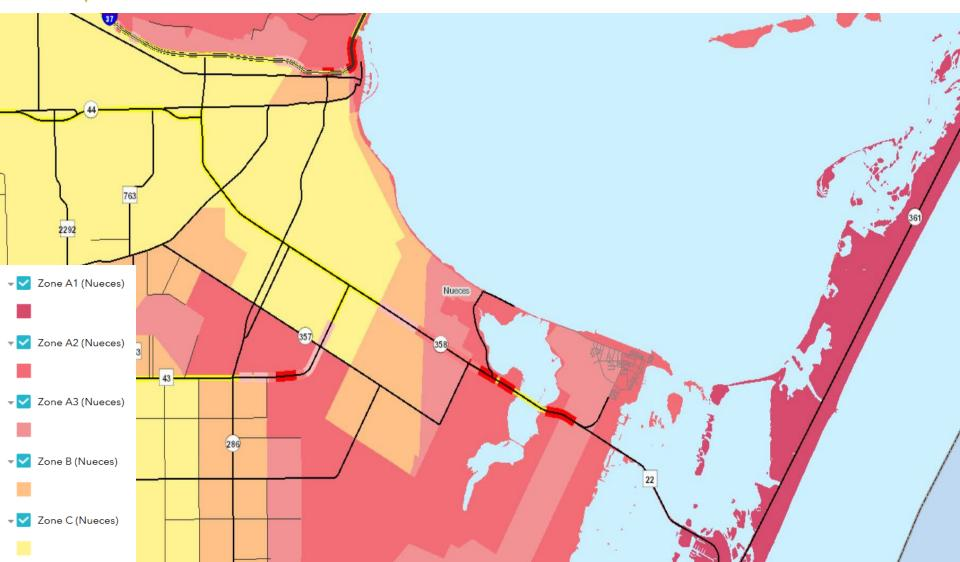


Travel to Mexico during an evacuation is **NOT AUTHORIZED!** 



# New Evacuation Zone Map







# New Evacuation Zone A1 Map







# New Evacuation Zone A2 Map

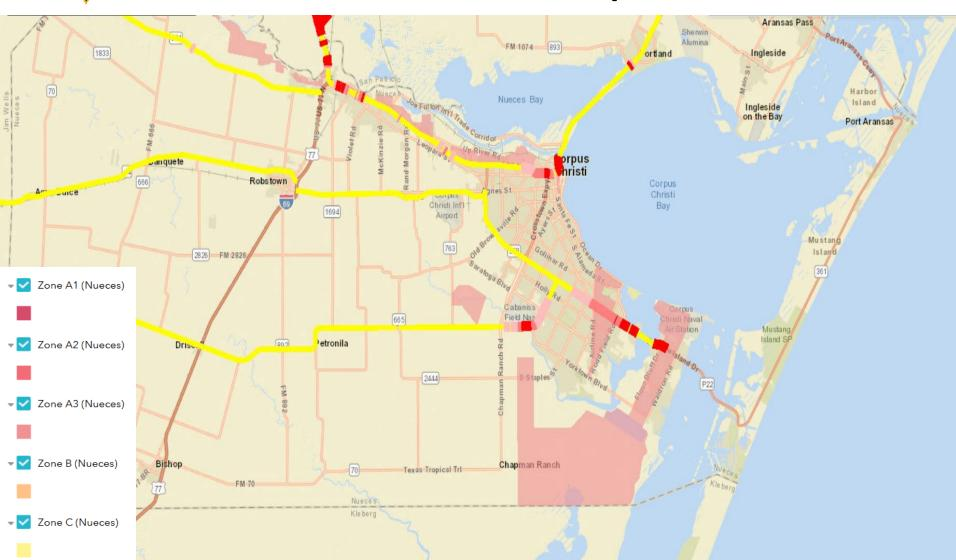






# New Evacuation Zone A3 Map







# New Evacuation Zone B Map

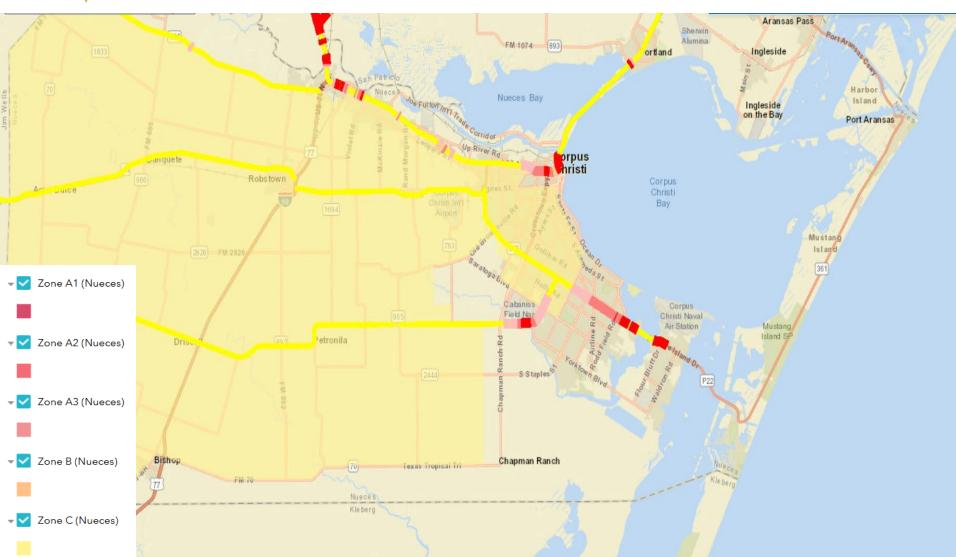






# New Evacuation Zone C Map







### **Evacuation routes**



- Most widely used route will be Interstate 37.
- Check <a href="https://drivetexas.org/">https://drivetexas.org/</a> to see current road closures.
- There are 5 other routes to safety that emergency officials are hoping residents will consider instead of getting stuck in major congestion.
- The recommendation is to take the route that makes the most sense to you and your family.
- Determine where you want to go and what route you're going to take, plan ahead of time.



## **Evacuation** routes

- Laredo via SH 44/US 59
- SA via FM 624/SH 16
- SA via US 181
- San Marcos via US 181/SH 123
- Austin via US 77/US 183
- I-37 has both EVACULANE & Contraflow Lanes

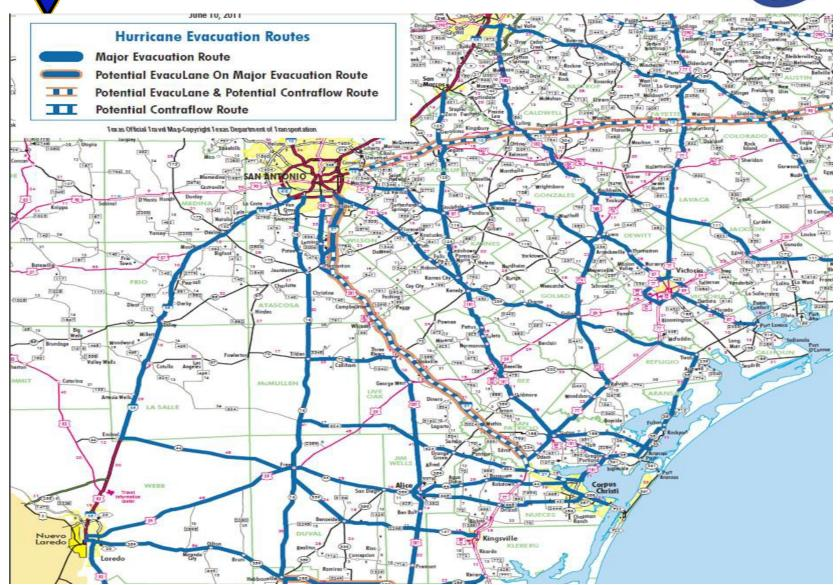






### **EVACUATION MAP**









- All personnel in an affected area are required to muster with their chain of command, providing the following info:
  - Location
  - Name/Age/Relationship to you of all personnel evacuated with you
  - Status/Needs
  - If unable to reach your immediate supervisor, call the NASCC hotline for information 1-877-378-8373
- If unable to contact your command, call the Navy Personnel Command Emergency Coordination Center (NPCECC) at 1-877-414-5358 or 1-866-297-1971 (TDD).



## Hurricane Preparedness Resources



- Command Info Line 1-877-378-8373
- American Red Cross: 1-877- 272-7337
- Navy marine Corps Relief: 361-961-3482
- NASCC EM : <u>Emergency Management</u>
- FEMA Website: <a href="http://www.fema.gov/">http://www.fema.gov/</a>
- NFAAS Website: <a href="https://navyfamily.navy.mil">https://navyfamily.navy.mil</a>
   (free smart phone app available)
- Disaster Assistance: <a href="http://www.disasterassistance.gov/">http://www.disasterassistance.gov/</a>
- City Of Corpus Christi: Ready CC
- CNIC Preparedness: <u>CNIC Emergency Management</u>



## Claims/Compensation



- Orders generated locally with Disaster Response Team (DRT) assistance "AFTER" landfall
- Claims processed and submitted locally with DRT assistance
- Active Military submit via DTS
- Civilian, dependents submit via 1351-2
- Mission Essential/Recovery Essential Personnel identified
- Ensure TWMS is update
  - Personal Recall Info (Phone #, Address)
  - Dependent info (DOB/Age)



## Evac Do's/Don'ts



## • Do RUN FROM THE WATER, HIDE FROM THE WIND!

- Evacuate within the prescribed area
- Utilize government travel card
  - All personnel
- Create an Administrative Go-Kit

### Don't

- Use 3<sup>rd</sup> Party Travel Agencies
- Use Air BnB
- Book and pay for rooms for non-dependents



## QUESTIONS ABOUT THIS PRODUCT



